September 30 - October 2, 2024 | Hawai'i Convention Center



MHAWAFI KILOHANA

Exploring Tourist Behaviors in Hawaii Using Big Data

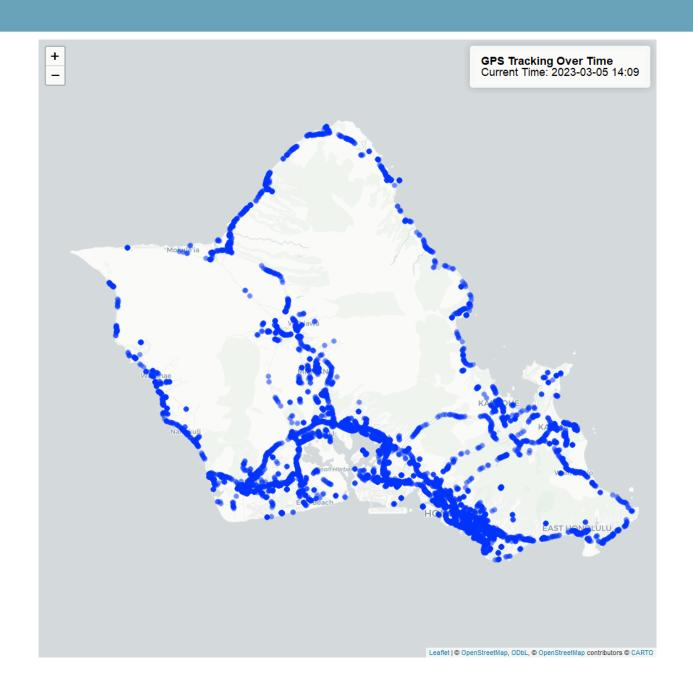
Xiaofeng Li, Ph.D., Assistant Professor School of Travel Industry Management Shidler College of Business The University of Hawaii at Manoa

Outline

- Identify tourists from big data
- Analyze tourist behaviors
 - Destination selection
 - Temporal distribution
 - Attraction-based visiting duration

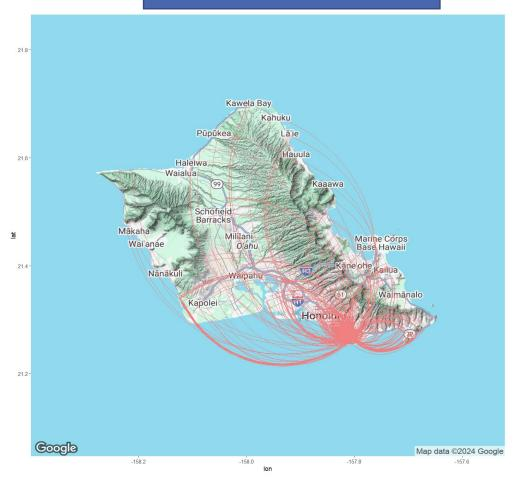
Vehicle GPS Data

- Data Sources:
 - Collected from connected vehicles
 - Multiple vehicle manufacturers
- Data information
 - Vehicle location (lat and lon)
 - Vehicle speed and movement
 - High resolution report every 1 to 10 seconds

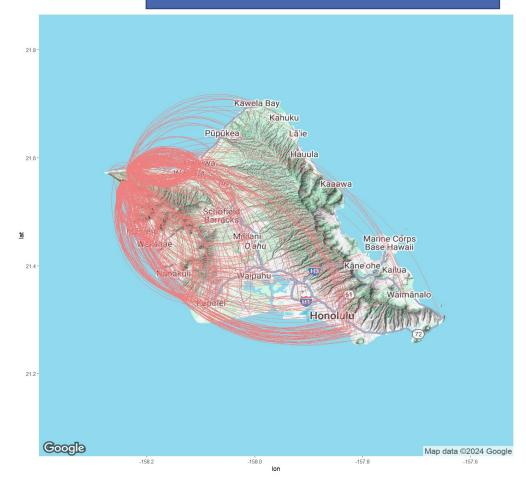


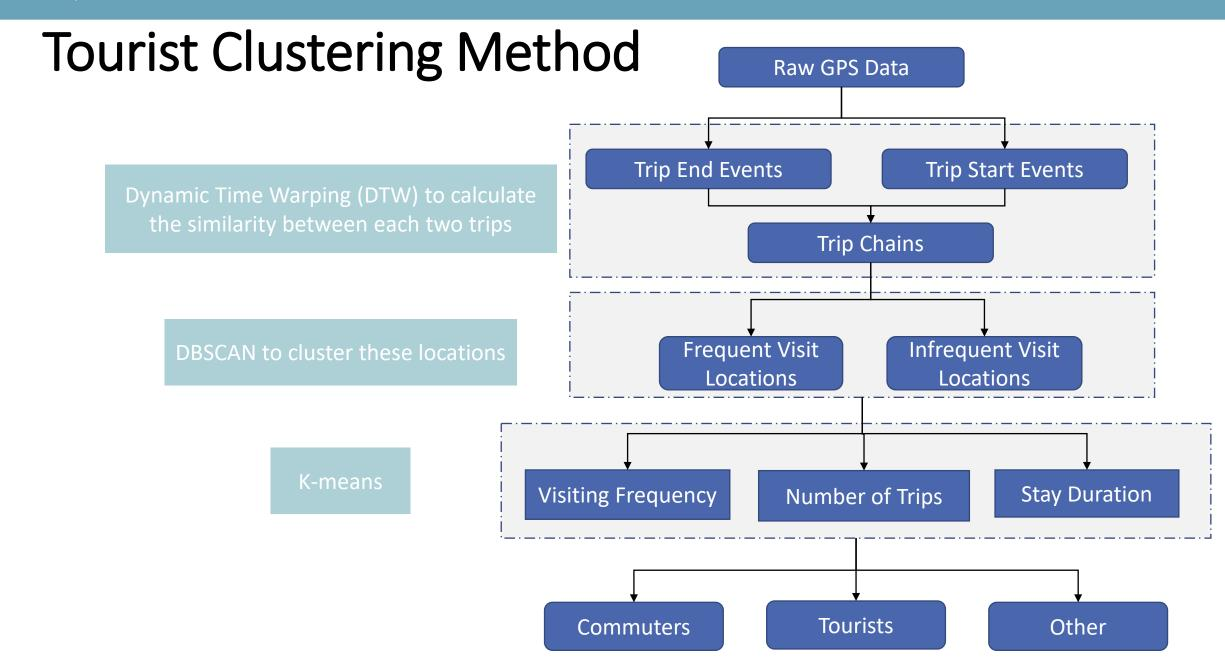
Origin-Destination from GPS Data





Trips to Kaena Point State Park



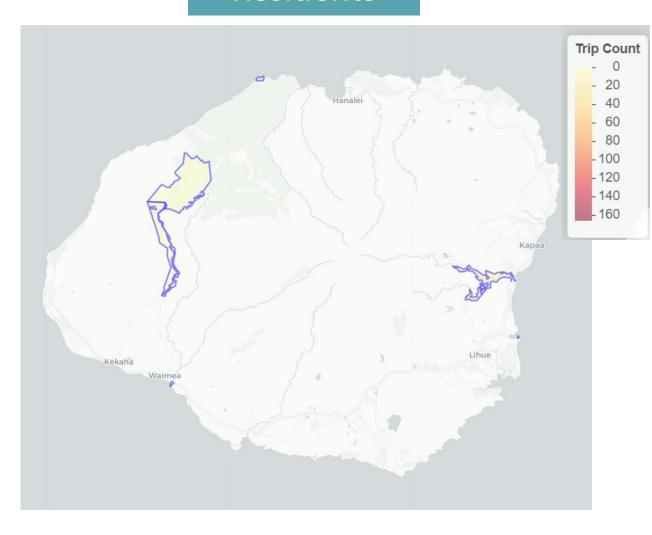


Spatial Distribution Analysis

Tourists

Kekaha

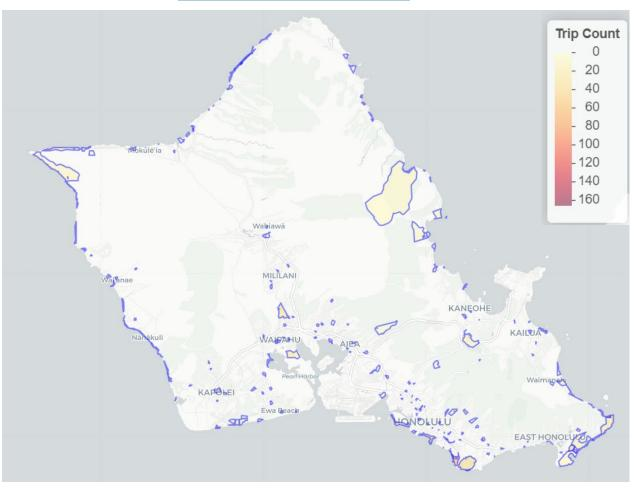
Residents



Spatial Distribution Analysis

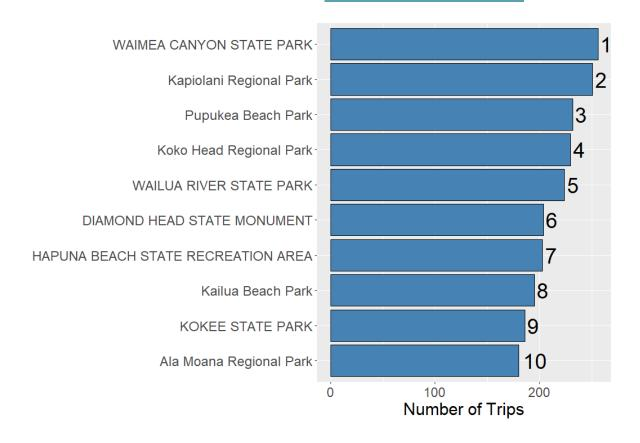
Tourists

Residents

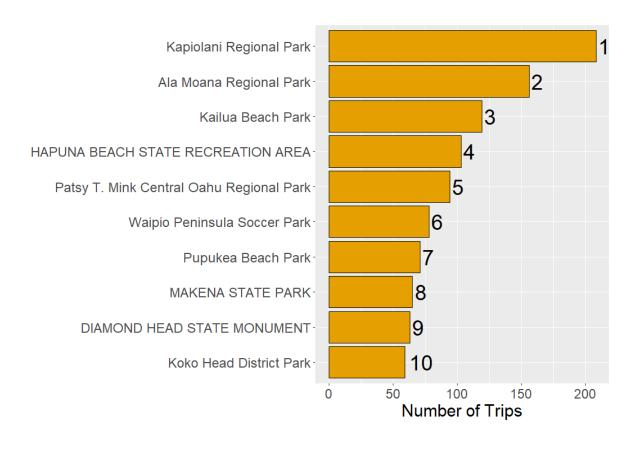


Attraction Ranking

Tourists



Residents

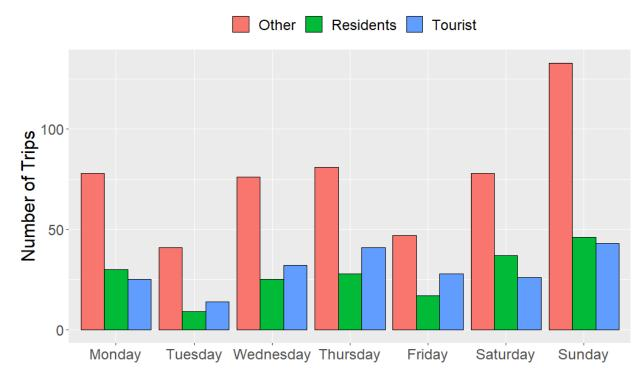


SH#DLER

Temporal Distribution Analysis

Ala Moana Regional Park



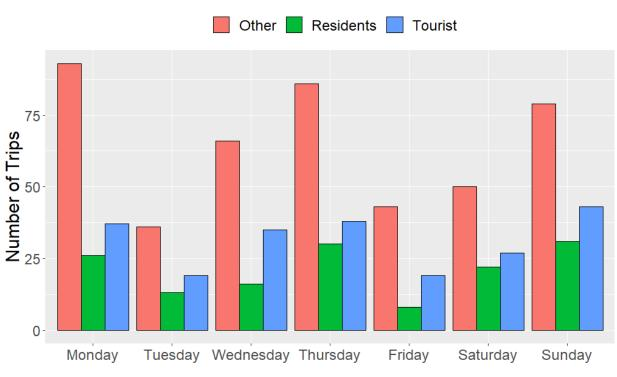


SH#DLER

Temporal Distribution Analysis

Kailua Beach Park

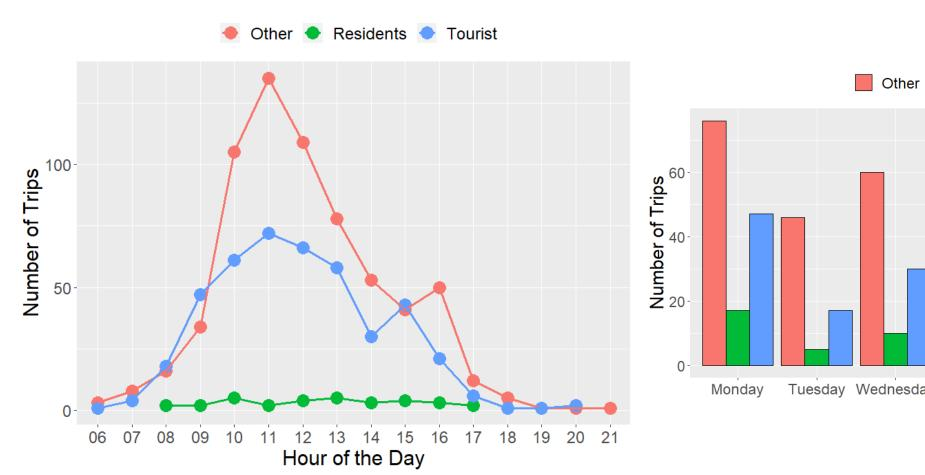


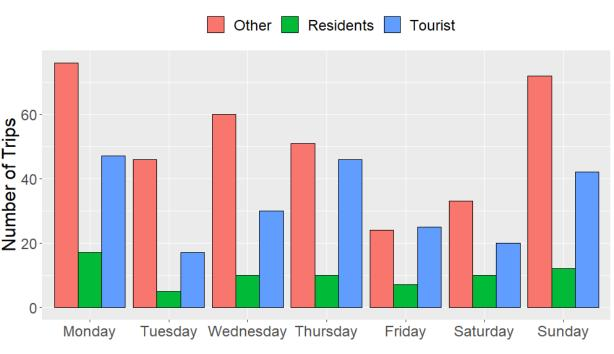


SH#DLER

Temporal Distribution Analysis

Waimea Canyon State Park

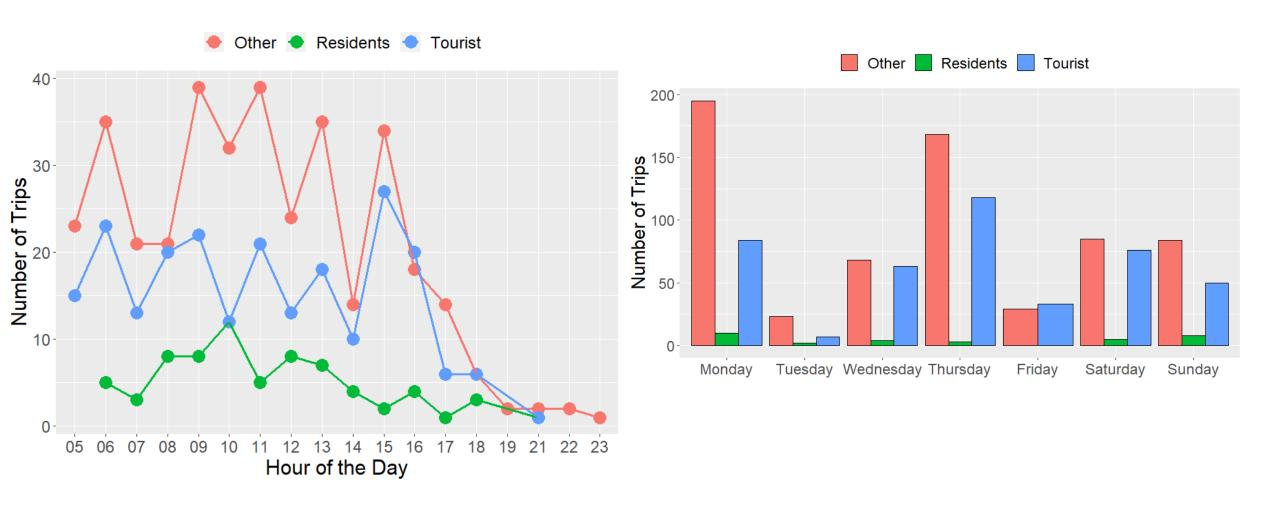




SH#DLER

Temporal Distribution Analysis

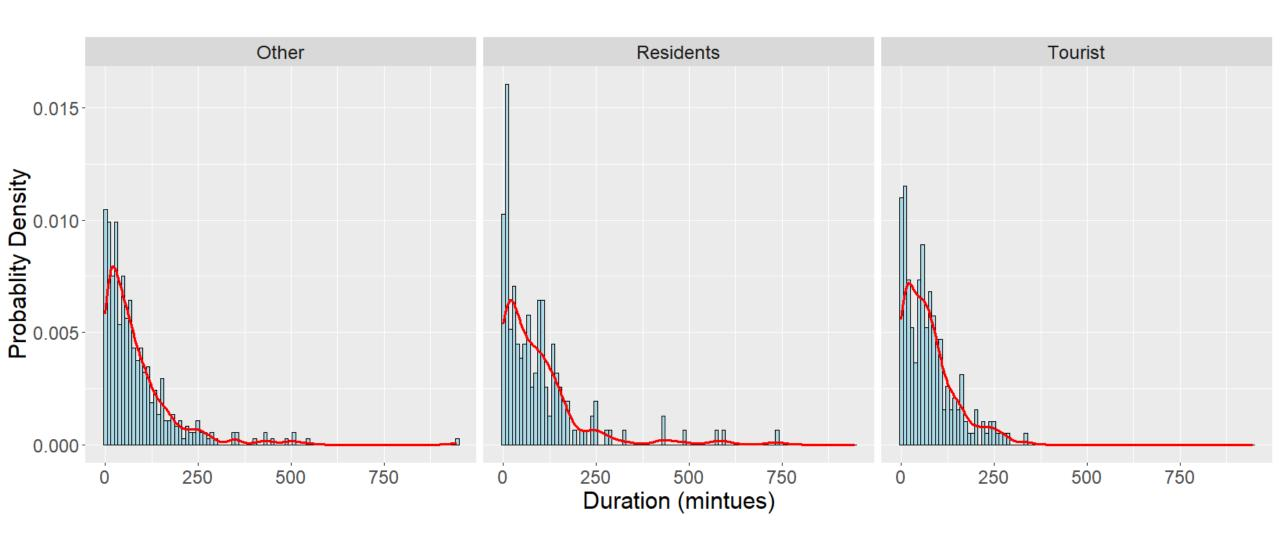
Diamond Head State Monument



SH#DLER

Visiting Duration Analysis

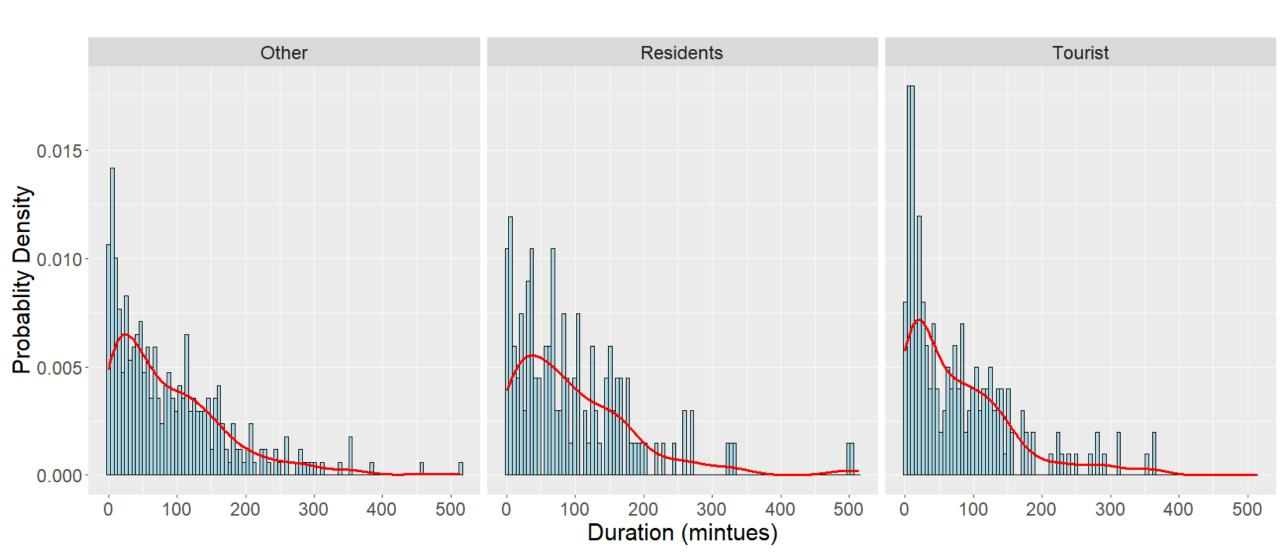
Ala Moana Regional Park



SH#DLER

Visiting Duration Analysis

Kailua Beach Park



SH#DLER

Visiting Duration Analysis

Diamond Head State Monument

